

Millbrook November 2018



Our Vision



Our vision is to be a leading global provider of test services to the industries that we serve

We will realise this vision through a relentless focus on our Priorities



Locations





Spectris Overview



Millbrook is part of the Test and Measurement business segment of Spectris plc



Spectris Overview



Millbrook is part of the Test and Measurement business segment of Spectris plc



Track Testing – UK















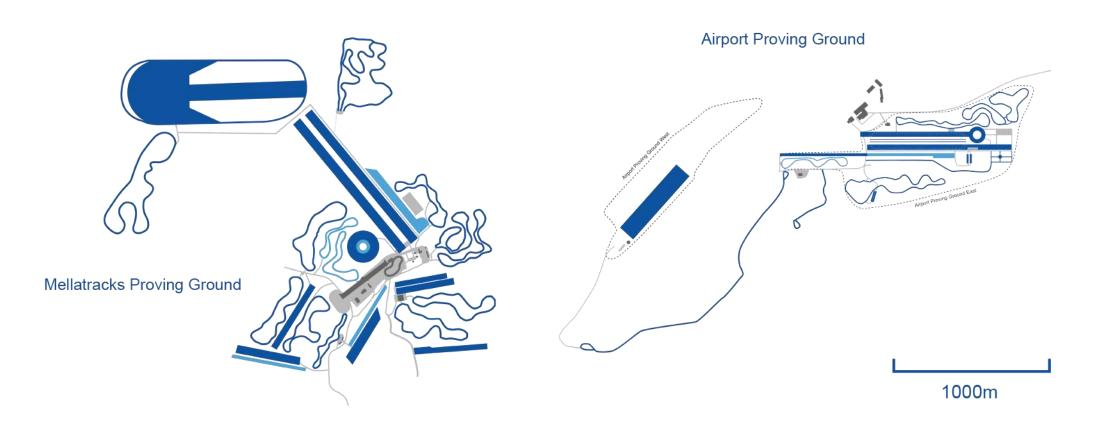






Track Testing – Finland





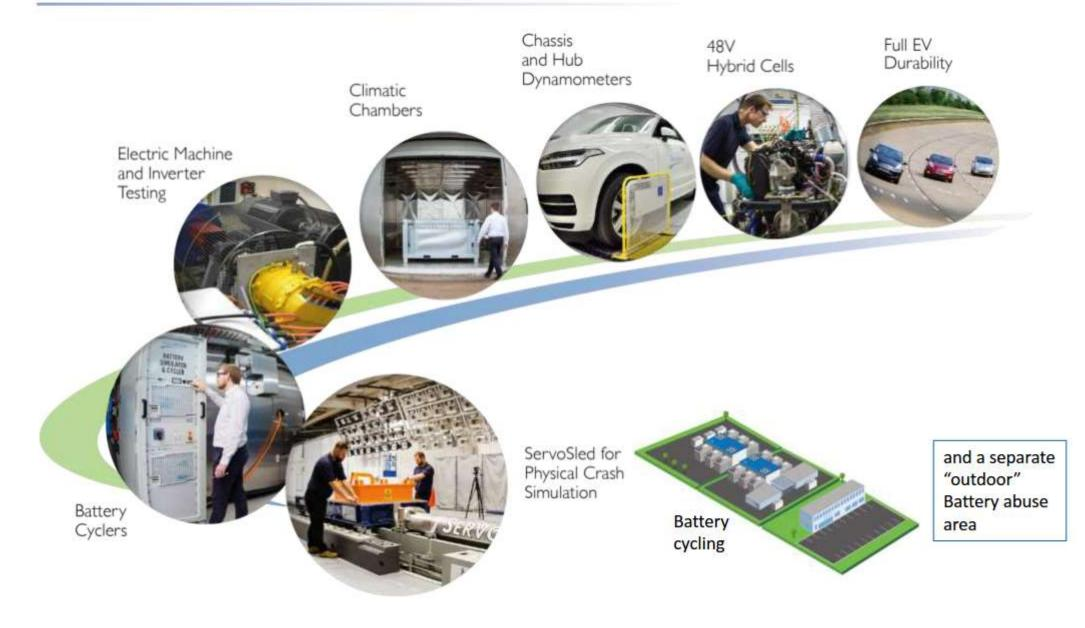
Propulsion Testing





Overview of Battery Test capabilities





Safety Testing

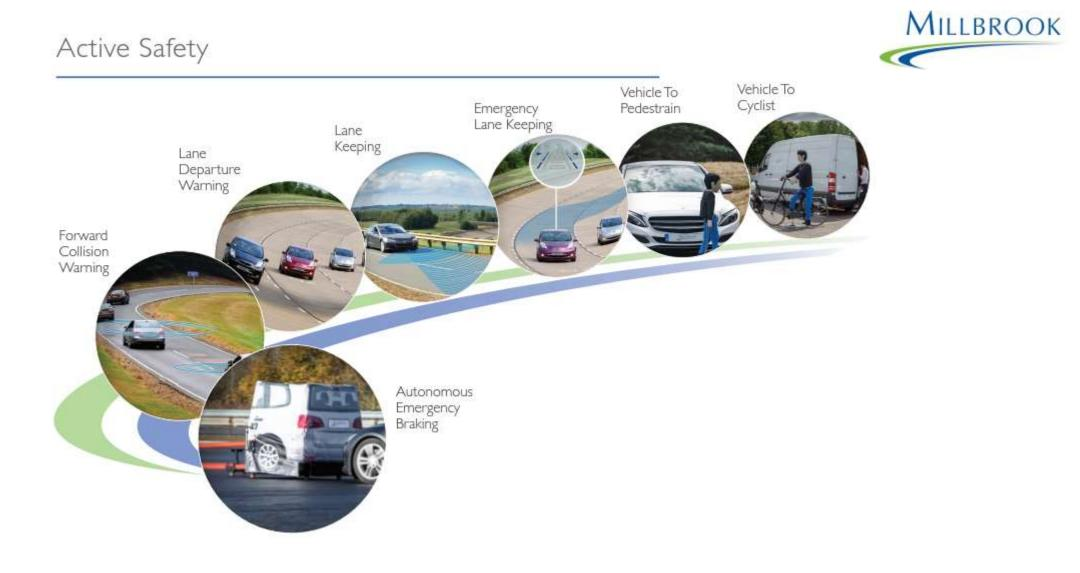




Vehicle Testing







CAV Testing







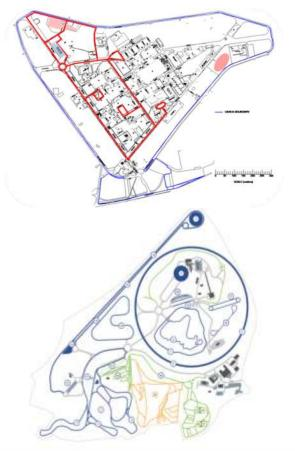
1. Your Project	2. What's innovative about it?
 Test services to the CAV industry 	 Clear path to on-road operation
 New test facilities Improved physical infrastructure 	 Open to all players
 Simulation suite V2X capability 	 Link to UK testbeds via Meridian
 DCMS 5G Testbed Already testing CAV's 	 No IP threat or compromise
3. The services you can offer?	4. The customers you seek?
 3. The services you can offer? Development, trials, test, demonstration 	 4. The customers you seek? Start up's, SME's, OEM's, consortia

© Millbrook Proving Ground Limited 2018

www.millbrook.co.uk

Future UK Testbed Investment and Operation

The UK's Controlled Urban Testbed – partnership with UK Atomic Energy Authority



- Groundbreaking collaboration across the urban mobility test sector
- Access to controlled sites with urban simulation
- Initial development at Millbrook, more mature development at RACE
- Culham site has 2,000 staff and semi-controlled urban test routes
- Linkage to UK CAV Testbed Ecosystem
- Under construction Q2, 2018, complementing existing facilities



- Full connectivity to high speed wifi, mobile and 5G emulation
- Co-located simulation suite on Millbrook site
- Provision of open source reference vehicles
- Latest technology traffic management systems
- Open to all, open all hours





Open all hours



Open to all Open now Available to all Available now Not an IP threat **Trusted and independent** Impartial, safe and secure Experienced 100% British Ease of entry **Reducing barriers to entry** SME and start up friendly **Outward facing** Hills, valleys, curves, straights and streets





10.44

Additional ADAS equipment

To update and expand current ADAS offer into CAV's:

- Data management
 equipment
- Inertial navigation and positioning (Datron)
- Additional targets (Moshon & ABD)
- Steering robot (ABD)
- Braking robot (ABD)











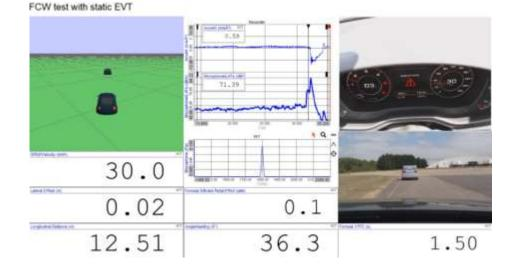




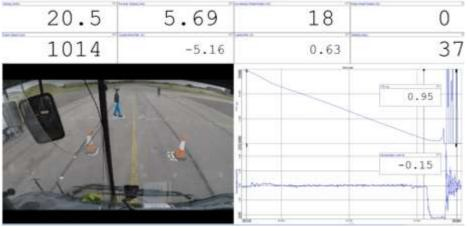
Data Acquisition & Positioning

Further equipment in addition to previously mentioned soft targets and driving robots:

- Data acquisition software
 - Polygon visualisation tool
- OxTS RT3003 inertial & navigational measurements
- High positional accuracy;
 - Proving Ground wide Racelogic RTK corrections to 2cm
 - Local OxTS RTK Base station to 1cm
 - NTRIP mobile network corrections on public road
- Vehicle-vehicle data links
- Multiple camera views
- Additional sensors can include;
 - Microphones for acoustic feedback
 - Accelerometers for haptic feedback
 - Vehicle CANbus parameters
 - Pedal position & force
 - Brake line pressures
 - Steering wheel angle & torque



BPNA-50 (Bus-Pedestrian Near-side Adult with 50% impact point)



© Millbrook Proetc Ground Limited 2018







Key Partner: Streetdrone



Open source reference vehicle

Available to all customers.

Configurable vehicle characteristics

Prefit with sensors, optional LIDAR

Available Q3, 2018



Specification

- Drive-by-Wire
- CAN bus interface
- Control of vehicle ancillaries
- Auxiliary Power Additional 12V system
- Autonomous Ready
- AV Platform NVIDIA DRIVE PX2
- AV Software NVIDIA DriveWorks
- Functional Safety
- Emergency Stop Button
- Data Server FreeNAS 4TB
- Option: 4G, Bluetooth Connectivity
- Front, roof, side and rear sensor mounting
- points
- Flat roof mounting area for LiDAR and GPS
- Flexible wiring options
- GPS
- IMU
- Wheel Speed Sensors
- Steering Angle Sensors
- Power Performance Diagnostics
- Actuator Monitoring
- Cameras 4 x GMSL FOV 60 2MP, 3 x GMSL FOV 120 2MP

Options

- GPS Bounding
- Remote Kill Switch
- LiDAR Velodyne Puck LITE™
- RADAR Continental ARS510
- 360 Camera Samsung Gear 360







MILLBROOK

Road signage

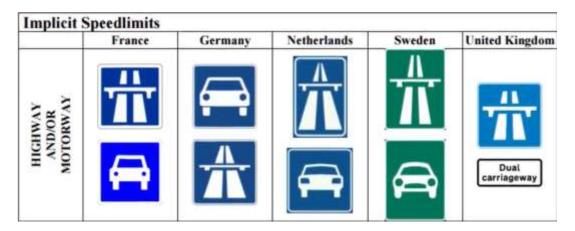
To offer fixed and variable road signage for CAV development:

- Traffic sign
 recognition
- Fixed signage with covers
- Digital variable signs











Proving Ground Scanning

Full 3D surface models in high resolution:

- Key partner: rFPro
- All tarmac and concrete tracks
- 1mm resolution
- Engineered surface and high graphics
- Suitable for simulation for CAV's and dynamics
- Saleable commodity on it's own
- Will be expanded to RACE @ Culham









Simulator Suite



Co-located at the trackside:

- Full range of simulation:
- Software in the loop
- Modelling in the Loop
- Hardware in the Loop
- System in the Loop
- Human in the Loop
- Vehicle in the Loop
- Complete framework being developed for CAV development and Validation
- Certification routes
 being explored

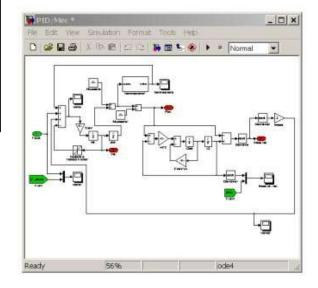


char chess_storage(1992) upd(100); char chess_storage(1992) alfs[22]; char chess_storage(1997) bmp[22]; char chess_storage(1997) limp[22]; char chess_storage(1997); lime[256];

uid perform_layert_decoding(ini_statt_ids)) votat ll:_derr, slfs_derr; votat bets, ll:_prev._detput; slphs = winit(-12); bets = winit(-12); int mem.pointer = winit_ids; // forward for dist_id0(res_id=)) ilr_prev = ind(mem_pointer); ilr_prev = ind(mem_pointer); ilr_prev = ind(mem_pointer); ilr_terr = ilr_curr; ilr_terr(i) = slfs_curr; ilr_terr(i) = llr_curr; ilr_terr = vig(hts,llr_curr);


// bachward + output fnc(int 1.5;15=0;15=1) alfa_curr = alfa[1]; output = sqralfa.corr, bsta); ope[-_sam__pointer] = output; lir_curr = tsp[1]; output = output + lir_curr; beta = vg(bsta, lir_curr;); lirsham_pointer] = output;















33/11/2018



35/11/2018





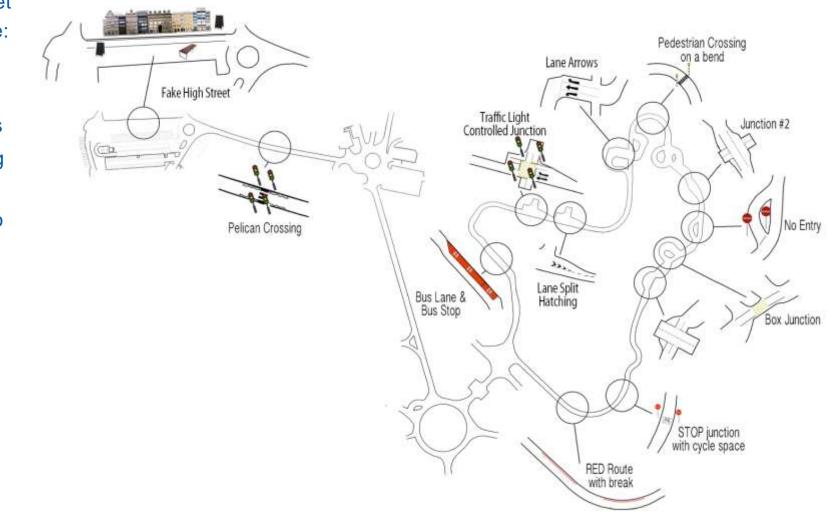


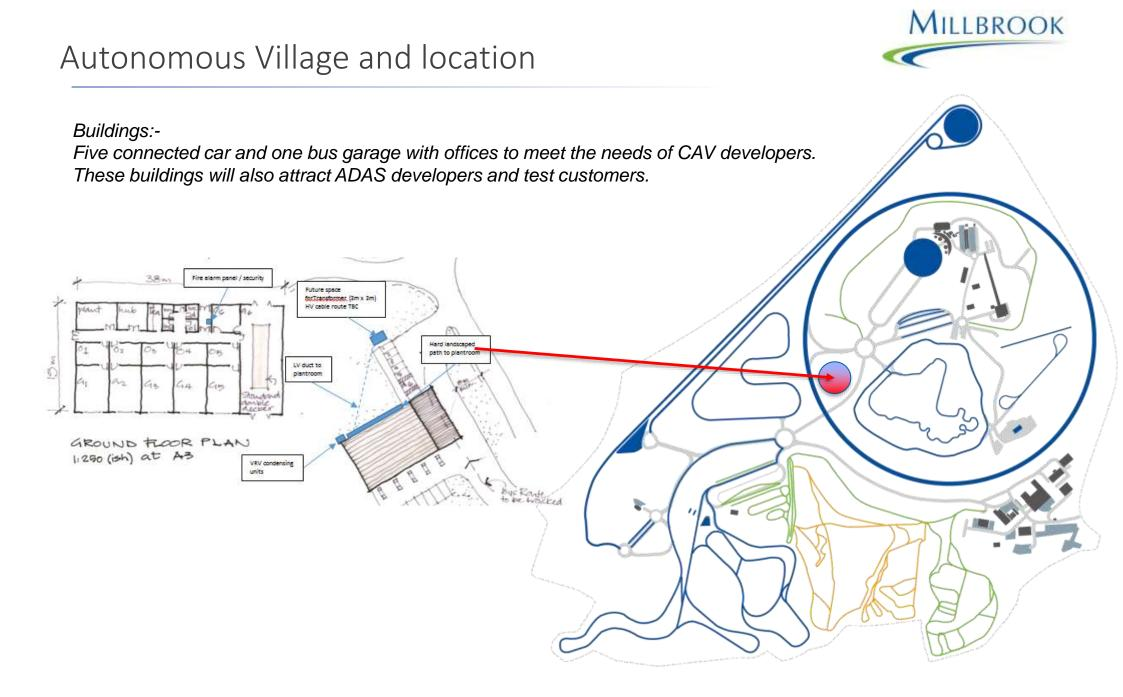


Local circuit modifications

Addition of real street layouts and furniture:

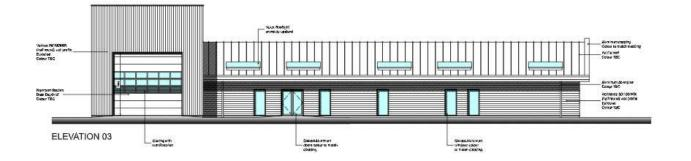
- Adaptation of City
 Circuit
- Working crossings
- To assist in testing and verification
- Flexible enough to adapt further





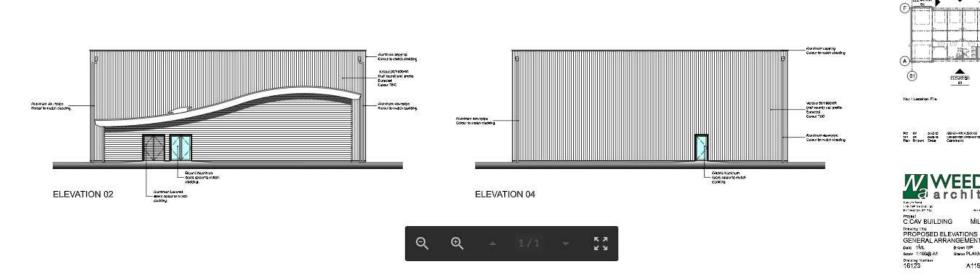


ELEVATION 01



New location, clustered working spaces:

- 5 vehicle garages
- 1 commercial garage
- Offices and meeting rooms in garages
- Located close to active tracks
- Build in 2019
- Contains simulation suite



bram MP

A1150

07

MILL BROOK PO

Ciccies P02

11250715A



Control systems and embedded systems are core technologies to improve automotive safety and comfort



Electronic Stability Control (ESC) Lane Keeping Assistance System (LKAS)



broad range of driver assistance functions already in production today

Standard features Hold assist Audi pre sense basic

- Audi pre sense city
- Park assist rear
- Adjustable speed limiter
- Cruise control system
- Break recommendation function

Parking assistance package

Surroundings camera

> Park assist

Tour assistance package

- Turn assist left
- > Adaptive cruise control
- Audi active lane assist
- Audi pre sense front
- > Obstacle avoidance assist
- Camera-based traffic sign recognition
- Predictive efficiency assistant
- > Traffic jam assist

City assistance package

- > Audi side assist
- > Exit warning
- > Audi pre sense rear
- > Park assist plus
- Rear cross-traffic assist
- > Reversing camera

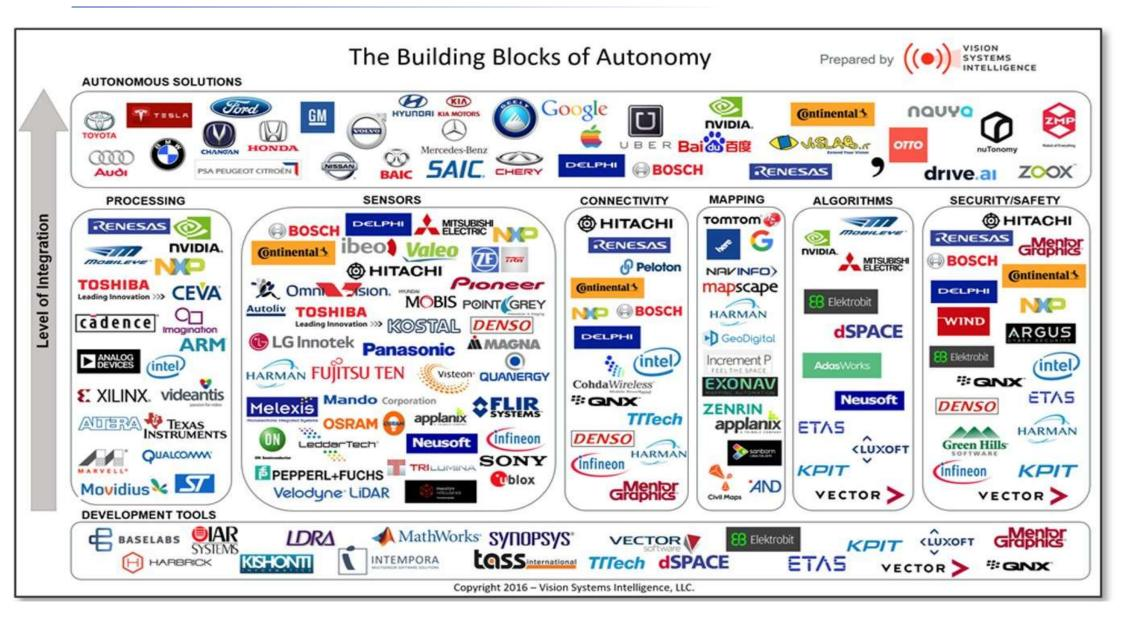
Additional options


- Trailer assist
- Main beam assist
- MMI navigation plus with MMI touch
- Night vision assistant



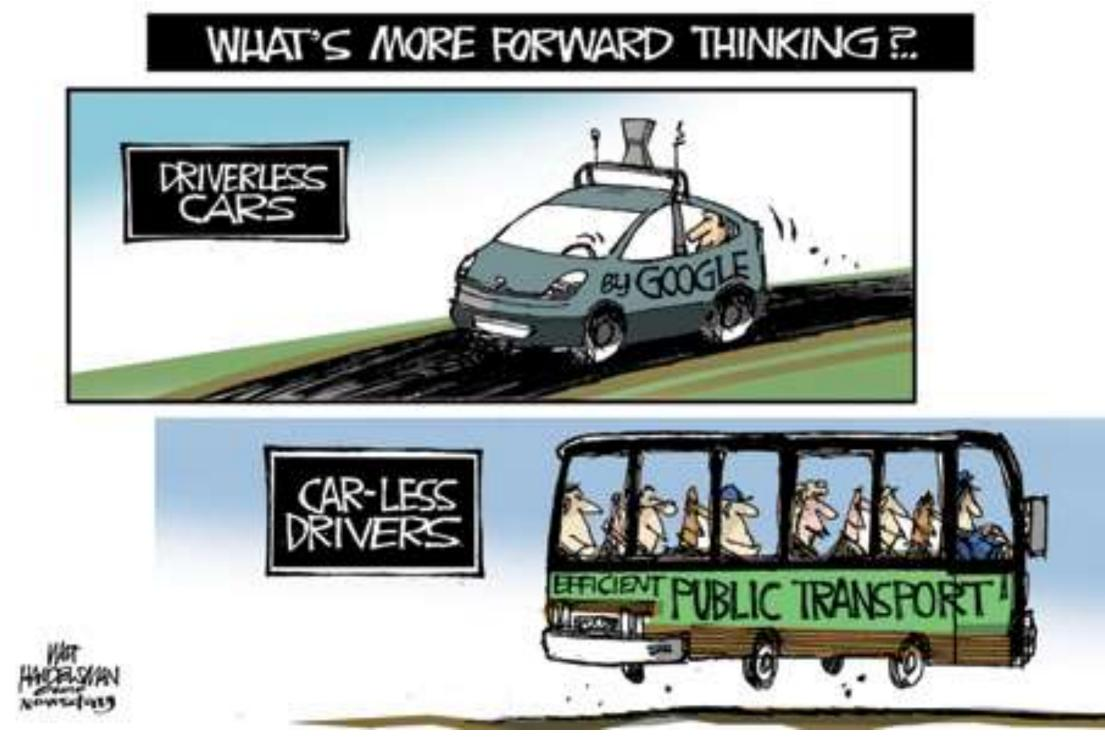
Autonomous?





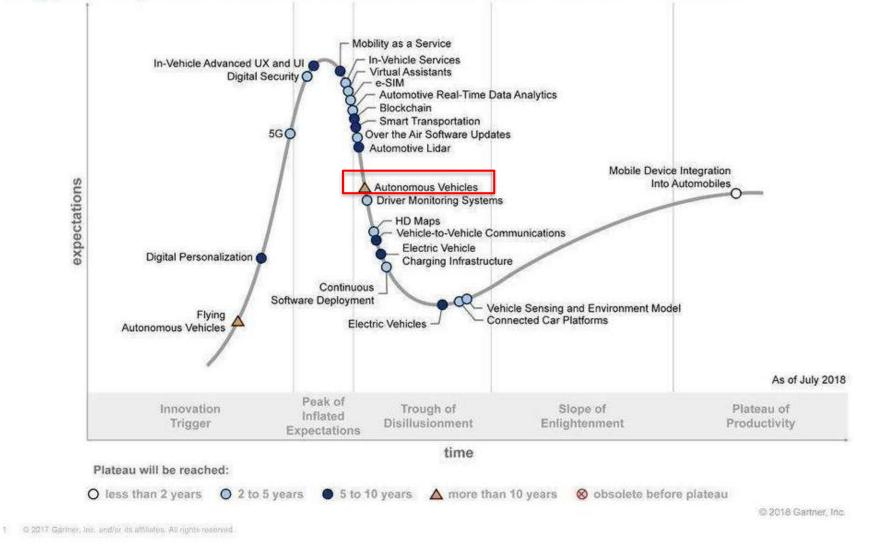


Governo





Hype Cycle for Connected Vehicles - 2018

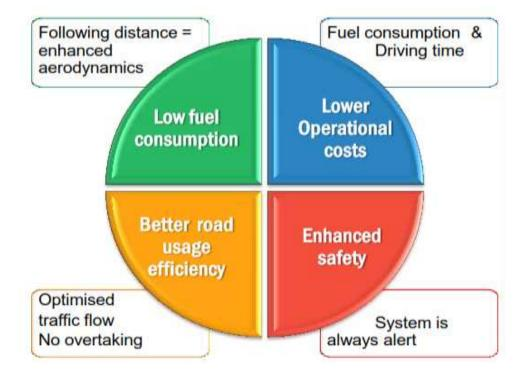




Gartner









www.millbrook.co.uk



THE COMING FLOOD OF DATA IN AUTONOMOUS VEHICLES



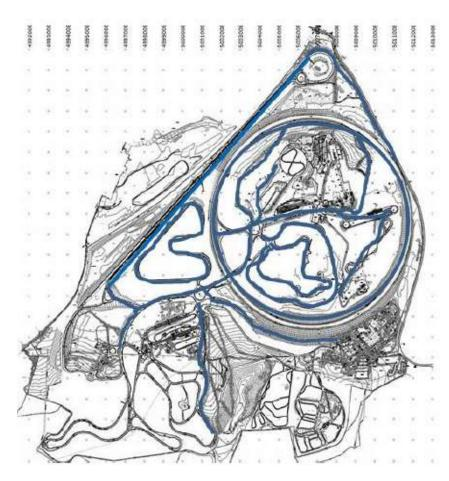




Connectivity (Fibre and Power)

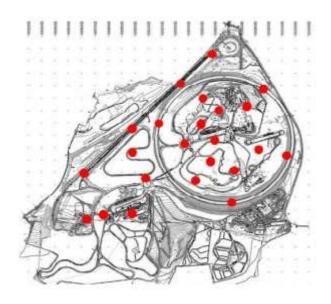
Addition of high speed fibre and wireless communications (802.11p):

- Key Partner: AWTG
- Creating a base infrastructure to provide Power and Fibre connectivity to all locations across the track facility
- 3G/4G coverage assurance across the entire track site.
- Tuneable mobile network for testing 5G and CCAV



Fibre network (14kms)





Wifi network (23 points)

Cisco Grant Project: Orkney Islands

The project is named 5G Rural First and will be based mainly on the Orkney Islands and in rural Shropshire and Somerset. This project will look at **smart farming, autonomous farm vehicles and remote veterinary inspections**.

Sensor City Grant: Liverpool

This project is based at Liverpool and includes public sector health suppliers, the NHS, university researchers etc. The focus here will be in patient care and monitoring, loneliness in older adults and communication between hospitals and the community.

Worcestershire5GConsortium:MalvernHills Science Park

This project sees O2 and BT involved along with companies such as Huawei looking at ways to increase industrial productivity robotics, cyber security, big data analytics and Augmented Reality over 5G. This testbed will be located at Malvern Hills Science Park.

5G Testbeds





Quickline Communications Grant: Rural across 7 counties This project is named the 5G Rural Integrated Testbed (5GRIT) and will be used to trial and test smart agriculture, 5G-ready AR apps for tourists and connecting poorlyserved communities across the following counties: Cumbria, Northumberland, North Yorkshire, Lincolnshire, Inverness-shire, Perthshire and Monmouthshire.

Airspan Communications Ltd Grant: Bedford

This project looks at the development and validation of connected and autonomous vehicles at the vehicle proving ground at Millbrook. The main focus for this project covers complicated cell-tower handoffs, and autonomous network vehicles bandwidth issues and how **5G** solutions connectivity could be transferable to both road and rail transportation.

West of England Combined Authority Grant: Bristol and Bath

This project is named 5G Smart Tourism and will have attractions in Bath roman baths and Bristol's Millennium Square. The project will focus on delivering **enhanced visual experiences for tourists via Augmented Reality (AR) and Virtual Reality (VR) technology.**